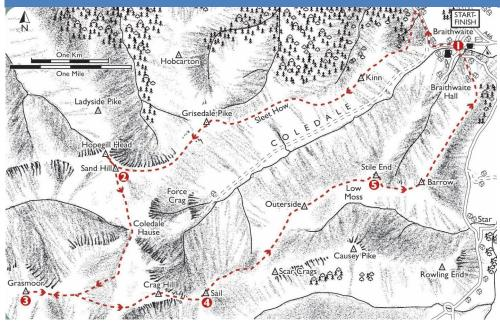
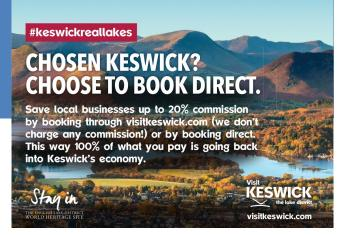


The Coledale Round





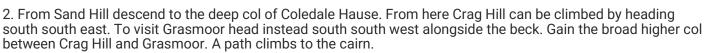
Start/Finish Braithwaite (NY231236)

Distance 11 miles (17.5km)

Time 7 - 8 hours
Height gain 1500m

Maps
OS Landranger 89 or 90, OS Explorer OL4, British Mountain Maps
Lake District (1:40 000) These directions should be used in conjunction with one of these maps

1. Follow the B5292 towards Whinlatter, after 300m follow the path on the left as it climbs then heads west to the first summit, Kinn, establishing you on the main ridge. Follow this to Grisedale Pike then Sand Hill and Hopegill Head.



- 3. Return east to the col, continue over it to Crag Hill. The descent to the southern ridge is down a narrow arête with steep slopes take care. Arrive at a narrow col and continue the climb to Sail.
- 4. Descend to the next col in an east north east direction. At the junction of paths take the one that skirts the steep fellside to gain the broad col / moss on the south west side of Outerside. Continue north east to the top of Outerside. Cross the summit, descend to a col at Low Moss. Cross this and climb Stile End.
- 5. Descend to the col at Barrow Door, turn east then east north east for Barrow. A fitting end offering fine views and a high level peek at Keswick and Derwentwater. Descent is simple, drop north east down the main ridge, then follow the path though Braithwaite Lodge to the village.



Ask yourself 3 questions before you set off:

- Am I confident I have the KNOWLEDGE & SKILLS for the day?
- Do I know what the WEATHER will be like?
- Do I have the right GEAR?

#beadventuresmart